

Bow River Crossing

What might the bridge look like?

This board illustrates the potential bridge types that are yet to be designed. The conceptual renderings show what the different bridge types could look like from different viewpoints.

Legend

Road

ROadwa

Abutment

LRT Surface Station

Public Realm Improvement Opportunity on Publicly Owned Land

LRT Integration with Adjacent Development

Public Sidewalk

Building Footprint

Future Development

Bus Stop

New Eau Claire Promenade

Image Viewpoint







View from McHugh Bluff of the Green Line LRT exiting downtown on arched bridge, looking



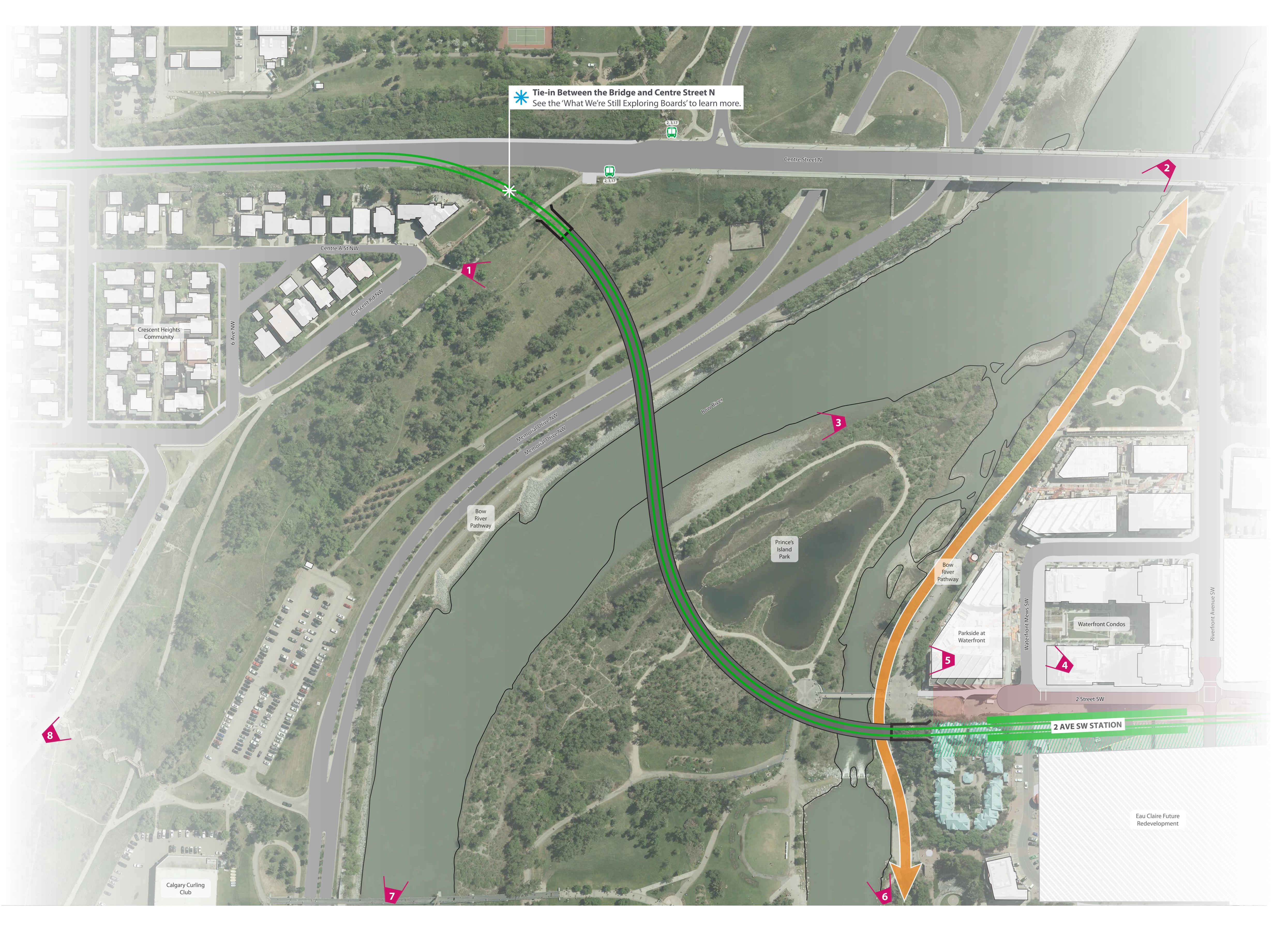
Distant view from Centre Street bridge of Green Line LRT crossing into downtown Calgary.



Westward view of cable bridge from shore of the Bow River Pathway.




Green Line LRT crossing the Bow River on arched bridge, looking northwest.







View of cable bridge looking north from the Bow River Pathway in the Eau Claire district.



Winter perspective from shore of Prince's Island Park of trestle bridge.



Trestle bridge and Green Line LRT in the distance from Prince's Island Bridge, looking east.



Southeast view of downtown Calgary and bridge from the Crescent Heights lookout stairs.